

RC215104 - RAVENSWOOD DEVELOPMENTS LIMITED STAGE 4F

Parent Property

919

| Property No | Parent_Valuation | Parent Address | |
|-------------|------------------|------------------------|--|
| 35994 | 2161410100 | 50 Bob Robertson Drive | |
| | | WOODEND | |

Land Id Parent_Legal 51201

LOT 9001 DP 576593 26.409500 Ha

Note: this is Sales Stage 4E

Ravenswood Developments Limited PO Box 390 Wanaka 9343

Developed Into

| Property No 36138 | Child_Valuation 2161410141 | Child_Addresses 46 Crossley Avenue WOODEND | <u>Land Id</u> 51336 | <u>Child Legal</u> LOT 728 DP 582033 0.050000 Ha | Child_Land_Address |
|----------------------|-------------------------------|--|-------------------------|--|--------------------|
| 36139 | 2161410142 | 43 Crossley Avenue WOODEND | 51337 | LOT 729 DP 582033 0.040600 Ha | |
| 36140 | 2161410143 | 24 Stackwood Avenue WOODEND | 51338 | LOT 730 DP 582033 0.052000 Ha | |
| 36141 | 2161410144 | 39 Crossley Avenue WOODEND | 51339 | LOT 731 DP 582033 0.044400 Ha | |
| 36142 | 2161410145 | 23 Stackwood Avenue WOODEND | 51340 | LOT 732 DP 582033 0.044200 Ha | |
| 36143 | 2161410146 | 37 Crossley Avenue WOODEND | 51341 | LOT 733 DP 582033 0.053700 Ha | |
| 36144 | 2161410147 | 35 Crossley Avenue WOODEND | 51342 | LOT 734 DP 582033 0.051600 Ha | |
| 36145 | 2161410148 | 33 Crossley Avenue WOODEND | 51343 | LOT 735 DP 582033 0.053800 Ha | |
| 36146 | 2161410149 | 31 Crossley Avenue WOODEND | 51344 | LOT 736 DP 582033 0.052800 Ha | |
| 36147 | 2161410150 | 29 Crossley Avenue WOODEND | 51345 | LOT 737 DP 582033 0.043900 Ha | |
| 36148 | 2161410151 | 27 Crossley Avenue WOODEND | 51346 | LOT 738 DP 582033 0.041800 Ha | |
| 36149 | 2161410152 | 25 Crossley Avenue WOODEND | 51347 | LOT 739 DP 582033 0.040400 Ha | |
| 36150 | 2161410153 | 23 Crossley Avenue WOODEND | 51348 | LOT 740 DP 582033 0.040000 Ha | |
| 36151 | 2161410154 | 21 Crossley Avenue WOODEND | 51349 | LOT 741 DP 582033 0.044900 Ha | |
| 36152 | 2161410155 | 19 Crossley Avenue WOODEND | 51350 | LOT 742 DP 582033 0.044200 Ha | |
| 36153 | 2161410156 | 17 Crossley Avenue WOODEND | 51351 | LOT 743 DP 582033 0.041500 Ha | |
| 36154 | 2161410157 | 15 Crossley Avenue WOODEND | 51352 | LOT 744 DP 582033 0.048100 Ha | |
| 36155 | 2161410158 | 18 Crossley Avenue WOODEND | 51353 | LOT 745 DP 582033 0.048400 Ha | |
| 36156 | 2161410159 | 20 Crossley Avenue WOODEND | 51354 | LOT 746 DP 582033 0.049400 Ha | |
| 36157 | 2161410160 | 22 Crossley Avenue WOODEND | 51355 | LOT 747 DP 582033 0.050400 Ha | |
| 36158 | 2161410161 | 24 Crossley Avenue WOODEND | 51356 | LOT 748 DP 582033 0.051300 Ha | |
| 36159 | 2161410162 | 26 Crossley Avenue WOODEND | 51357 | LOT 749 DP 582033 0.051200 Ha | |
| 36160 | 2161410163 | 28 Crossley Avenue WOODEND | 51358 | LOT 750 DP 582033 0.040000 Ha | |

Waimakariri District Council - Subdivision Listing

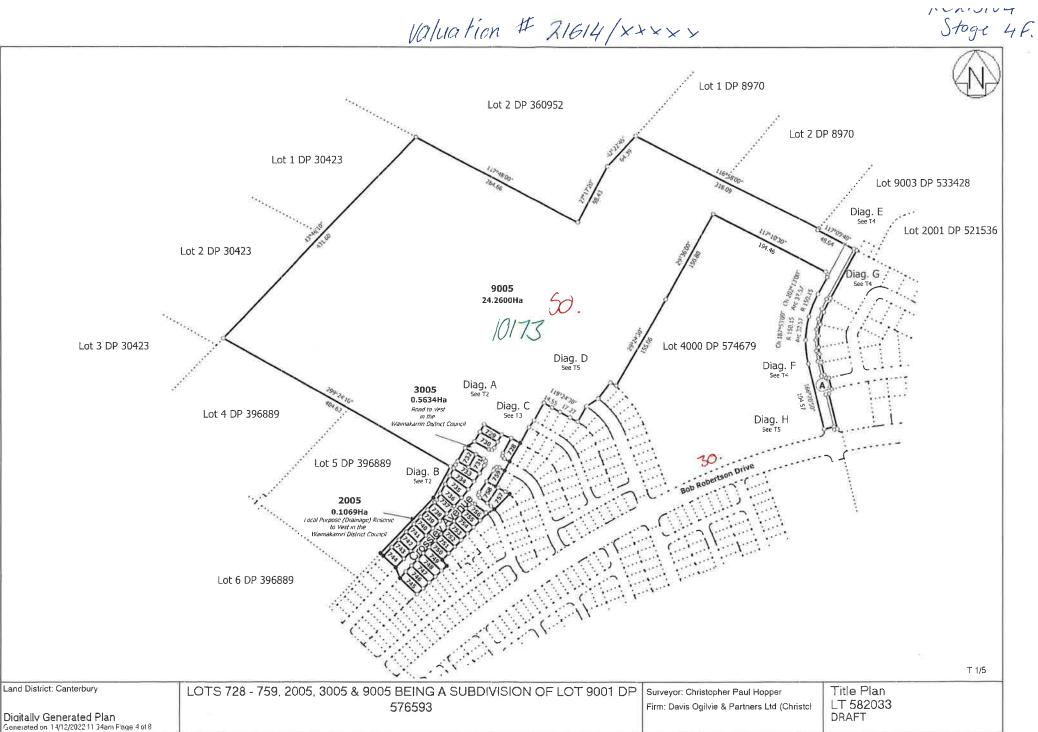
919 RC215104 - RAVENSWOOD DEVELOPMENTS LIMITED STAGE 4F

Parent Property

| Property No 36161 | Parent_Valuation 2161410164 | Parent Address 30 Crossley Avenue WOODEND | <u>Land Id</u> 51359 | <u>Parent_Legal</u> LOT 751 DP 582033 0.040900 Ha |
|----------------------|--------------------------------|---|-------------------------|---|
| 36162 | 2161410165 | 32 Crossley Avenue WOODEND | 51360 | LOT 752 DP 582033 0.040300 Ha |
| 36163 | 2161410166 | 34 Crossley Avenue WOODEND | 51361 | LOT 753 DP 582033 0.040000 Ha |
| 36164 | 2161410167 | 36 Crossley Avenue WOODEND | 51362 | LOT 754 DP 582033 0.040000 Ha |
| 36165 | 2161410168 | 38 Crossley Avenue WOODEND | 51363 | LOT 755 DP 582033 0.040200 Ha |
| 36166 | 2161410169 | 2 Oakleigh Street WOODEND | 51364 | LOT 756 DP 582033 0.041900 Ha |
| 36167 | 2161410170 | 3 Oakleigh Street WOODEND | 51365 | LOT 757 DP 582033 0.054900 Ha |
| 36168 | 2161410171 | 42 Crossley Avenue WOODEND | 51366 | LOT 758 DP 582033 0.055000 Ha |
| 36169 | 2161410172 | 44 Crossley Avenue WOODEND | 51367 | LOT 759 DP 582033 0.044100 Ha |
| 36170 | 2161410173 | 50 Bob Robertson Drive WOODEND | 51368 | LOT 9005 DP 582033 24.260000 Ha |
| 36171 | 2161410174 | 13 A Crossley Avenue WOODEND | 51369 | LOT 2005 DP 582033 0.106900 Ha |

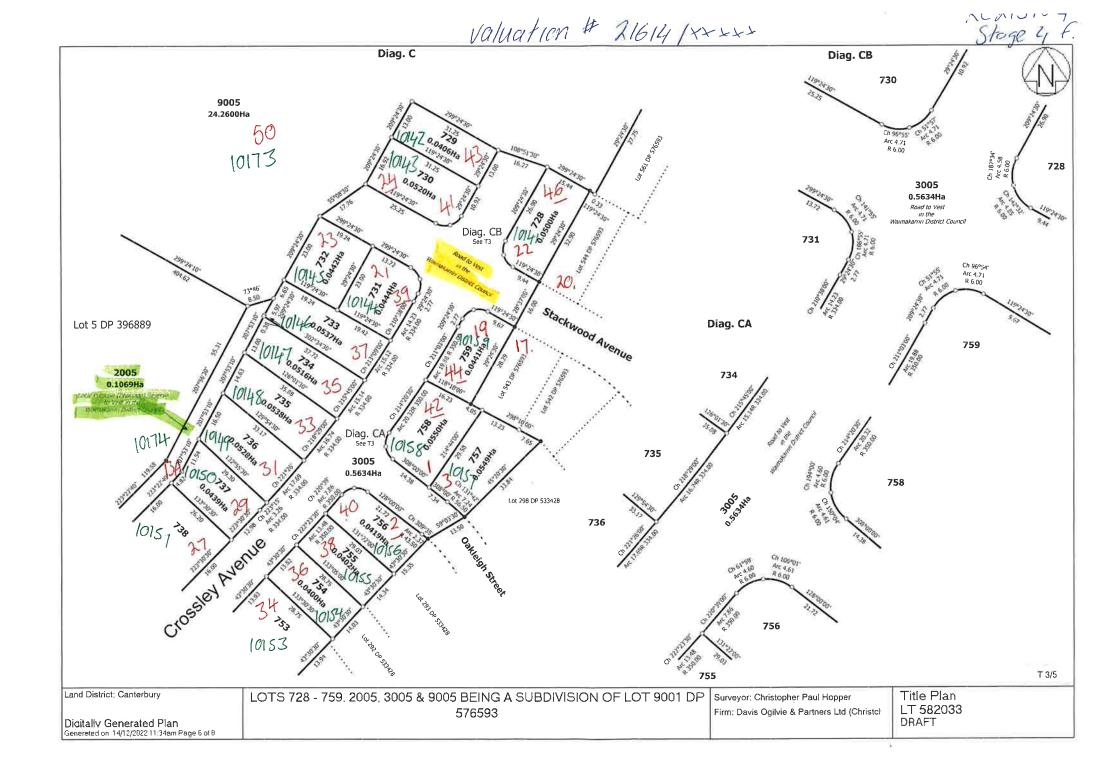
.

Valuation # 21614/xxxxx

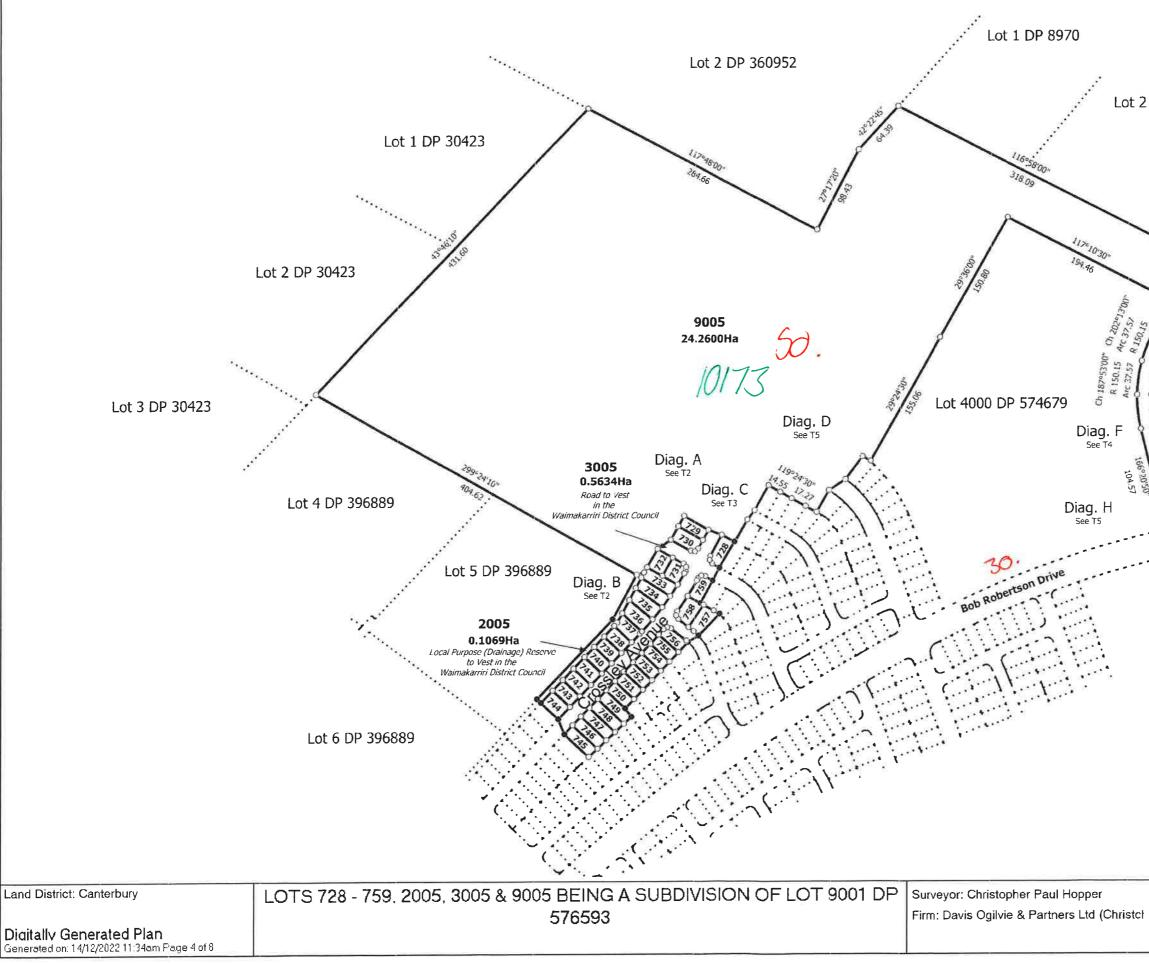


valuation # 21614/xxxx





Valuation # 21614/xxxxx



Lot 2 DP 8970 Lot 9003 DP 533428 Diag. E Lot 2001 DP 521536 Diag. T 1/5 Title Plan LT 582033 DRAFT

RCZISIO4 Stoge 4F.

